#### DEPUTY GENERAL MANAGER'S REPORT April 26, 2019

TO: Board of Directors

FROM: Suha Kilic, Deputy GM/CFO

SUBJECT: Supplemental Traffic Enforcement Program

Quarter Ending March 31, 2019

During the three-month and twelve-month periods ending March 31, 2019 CHP issued 110 (39 for unsafe speed) and 576 (228 for unsafe speed) citations, respectively. The numbers of citations for the previous three-month and twelve-month periods ending December 31, 2018 were 155 (38 for unsafe speed) and 641 (258 for unsafe speed). CHP also gave 124 verbal warnings and assisted 115 motorists during the quarter. The citations are presented by type in the attached pie charts. Number of citations for the 19 general locations (12 locations identified by a 2006 DMFPO survey, plus 7 locations added based on the feedback and field observations) are presented on the attached maps.

The four mobile speed monitor/display units have been rotated among locations during the quarter. The average speeds in most residential zones remain near or below 25 mph with the exception of sections of the Forest Lodge, Sloat, Lopez and Forest Lake Roads. The average and 85% speeds on those highly travelled roads remain near or below 30 mph, and 35 mph, respectively.

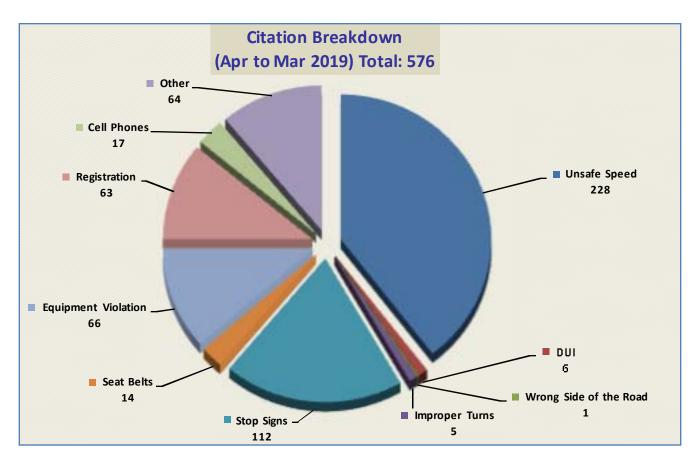
#### Also attached are:

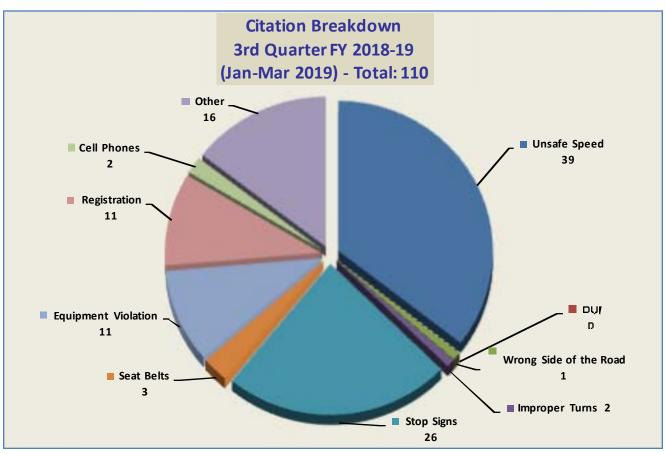
- Vehicle traffic and speed statistics at locations with higher recorded speeds.
   According to the manufacturer, the monitors may record fast moving objects other than vehicles.
- 2) Speed Summary Reports from radar monitor locations.

Encl. Agenda Item No. 13

#### Vehicle traffic and speed statistics at locations with higher recorded speeds

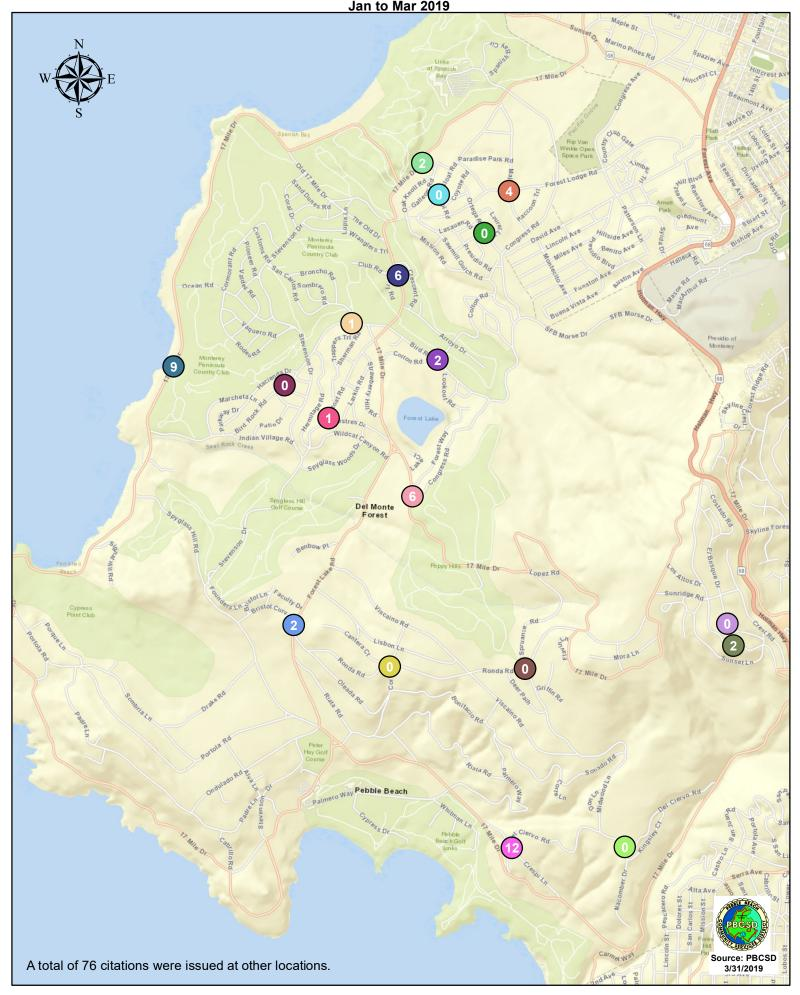
	Travel	Period	# of	41 to	46 to	Over
Location	Direction	2017	Measurements	45 mph	50 mph	50 mph
Forest Lodge		1/28-2/3				
near Majella	East	(7 Days)	11,687	45	7	1
		2/4-2/10				
II .	West	(7 Days)	14,903	47	6	1
		3/4-3/10				
II .	II .	(7 Days)	8,570	1	0	0
Sloat Rd		1/28-2/3				
near Wranglers Tr	North	(7 Days)	12,664	39	4	0
		3/11-3/17				
п	=	(7 Days)	9,335	5	0	0
		2/4-2/10				
н	South	(7 Days)	17,197	37	3	0
		3/18-3/21				
п	=	(4 Days)	7,153	37	7	1
Lopez Rd		3/25-3/31				
near Congress	North	(7 Days)	4,798	52	7	0
		1/7-1/13				
11	South	(7 Days)	3,688	15	2	0
Forest Lake Rd		2/11-2/17				
near Bristol curve	North	(7 Days)	9,658	22	3	0
		3/25-3/31				
11	II	(7 Days)	6,935	30	4	0
		1/7-1/13				
11	South	(7 Days)	7,172	42	2	1
		2/19-2/24				
11	II	(5 Days)	6,923	26	3	1
TOTAL			120,683	398	48	5
%				0.33%	0.04%	0.00%



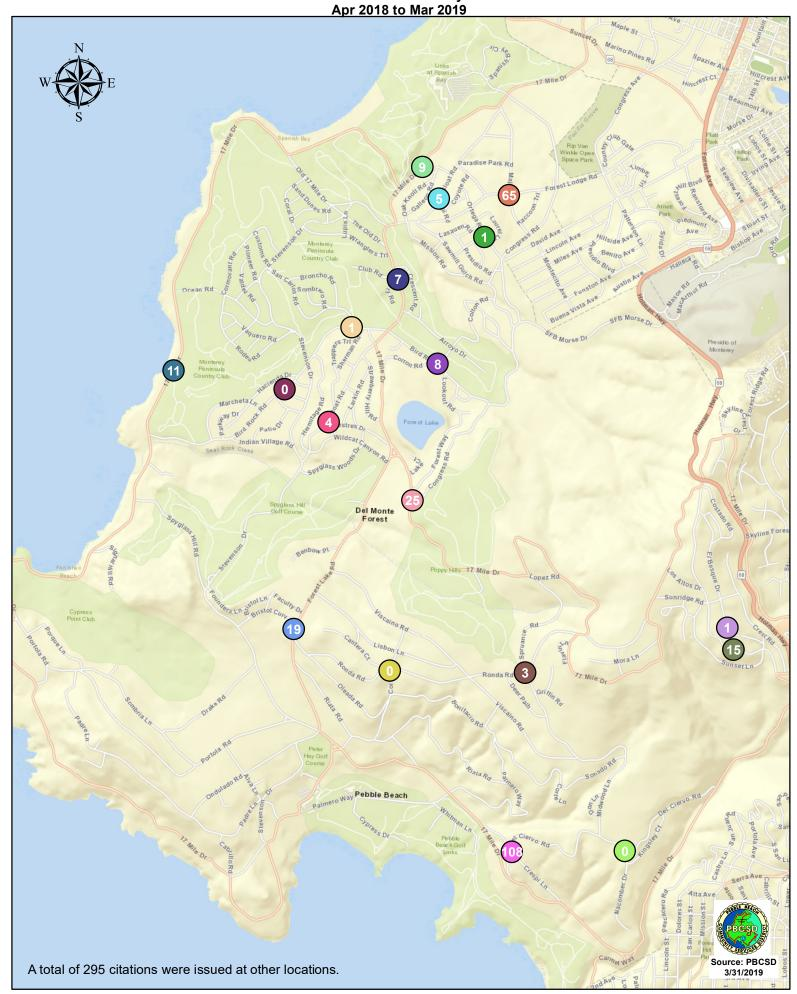


Note: In addition to the citations above, CHP gave 124 verbal warnings and assisted 115 motorist during 3rd Quarter FY 2018-19.

CHP Traffic Enforcement Program Number of Citations Issued by Locations Jan to Mar 2019



CHP Traffic Enforcement Program Number of Citations Issued by Locations Apr 2018 to Mar 2019



# **Extended Speed Summary Report**



Generated by Nijesh Sthapit from Pebble Beach Community Services on Apr 19, 2019 at 8:36:44 AM

Time of Day: 0:00 to 23:59 Dates: 1/28/2019 to 2/2/2019

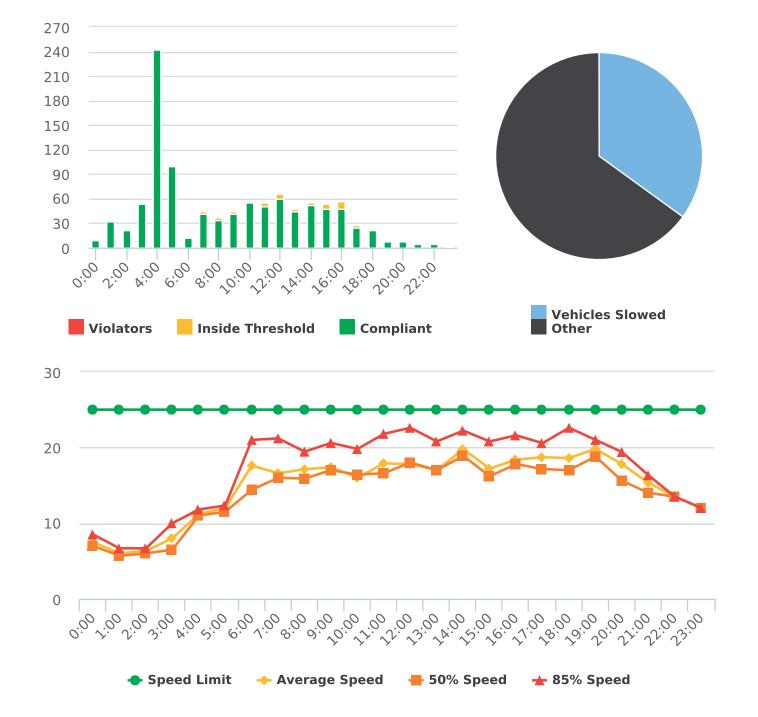
Site: Sloat Road, 1N - Sloat & Lost Barranca (2844 Sloat)

### **Overall Summary**

Total Days of Data: 6 Speed Limit: 25 Average Speed: 14.98 50th Percentile Speed: 14.16 85th Percentile Speed: 17.22 Pace Speed Range: 11-21

Minimum Speed: 5 Maximum Speed: 35

Display Status: Speed Display Average Volume per Day: 177.8



### **Extended Speed Summary Report**



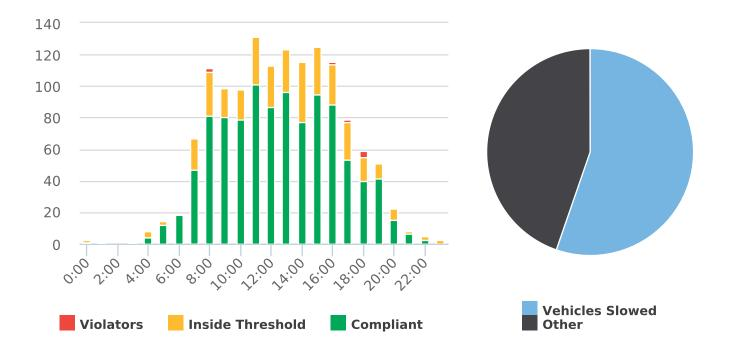
Generated by Nijesh Sthapit from Pebble Beach Community Services on Apr 19, 2019 at 9:21:24 AM

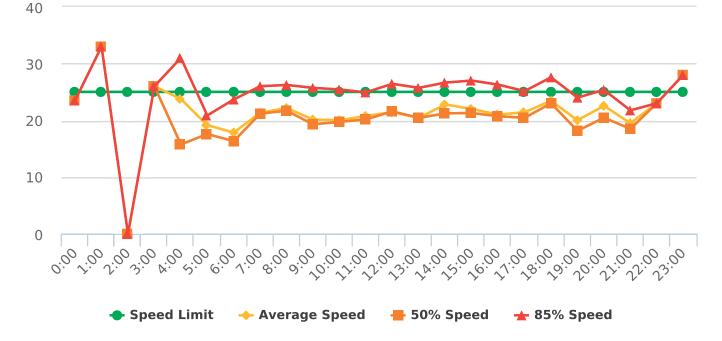
Time of Day: 0:00 to 23:59 Dates: 3/11/2019 to 3/17/2019 Site: Sloat Road, 1N - Sloat & Lost Barranca (2844 Sloat)

### **Overall Summary**

Total Days of Data: 7 Speed Limit: 25 Average Speed: 22.31 50th Percentile Speed: 21.34 85th Percentile Speed: 25.79 Pace Speed Range: 17-27 Minimum Speed: 5
Maximum Speed: 44

Display Status: Speed Display Average Volume per Day: 195.9





# **Extended Speed Summary Report**



Generated by Nijesh Sthapit from Pebble Beach Community Services on Apr 19, 2019 at 8:39:2 AM

Time of Day: 0:00 to 23:59 Dates: 2/4/2019 to 2/9/2019

Site: Sloat Road, 1N - Sloat & Lost Barranca (2844 Sloat)

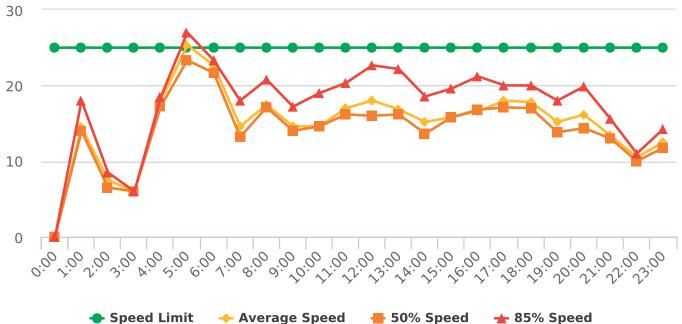
### **Overall Summary**

Total Days of Data: 6 Speed Limit: 25 Average Speed: 15.57 50th Percentile Speed: 14.75 85th Percentile Speed: 18.24 Pace Speed Range: 11-21

Minimum Speed: 5 Maximum Speed: 39

Display Status: Speed Display Average Volume per Day: 167.8





# **Extended Speed Summary Report**



Generated by Nijesh Sthapit from Pebble Beach Community Services on Apr 19, 2019 at 9:23:12 AM

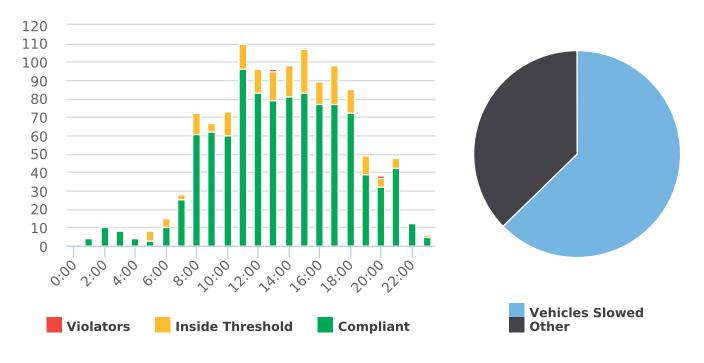
Time of Day: 0:00 to 23:59 Dates: 3/18/2019 to 3/24/2019 Site: Sloat Road, 1N - Sloat & Lost Barranca (2844 Sloat)

### **Overall Summary**

Total Days of Data: 7 Speed Limit: 25 Average Speed: 17.86 50th Percentile Speed: 17.16 85th Percentile Speed: 21.33 Pace Speed Range: 15-25

Minimum Speed: 5 Maximum Speed: 38

Display Status: Speed Display Average Volume per Day: 175.1





### **Extended Speed Summary Report**



Generated by Nijesh Sthapit from Pebble Beach Community Services on Apr 19, 2019 at 8:37:28 AM

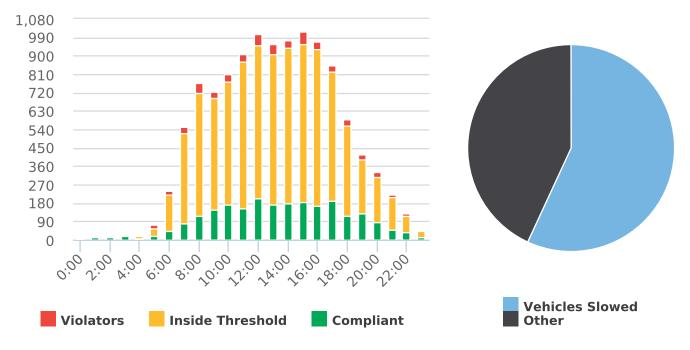
Time of Day: 0:00 to 23:59 Dates: 1/28/2019 to 2/3/2019 Site: Forest Lodge Road, 2E - Forest Lodge near Majella Rd.,

# **Overall Summary**

Total Days of Data: 7 Speed Limit: 25 Average Speed: 27.59 50th Percentile Speed: 27.25 85th Percentile Speed: 31.43 Pace Speed Range: 23-33

Minimum Speed: 5 Maximum Speed: 52

Display Status: Speed Display Average Volume per Day: 1669.6





# **Extended Speed Summary Report**



Generated by Nijesh Sthapit from Pebble Beach Community Services on Apr 19, 2019 at 8:39:53 AM

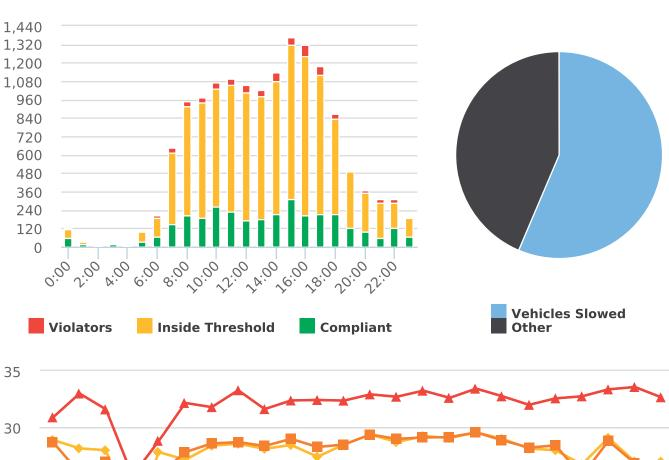
Time of Day: 0:00 to 23:59 Dates: 2/4/2019 to 2/10/2019 Site: Forest Lodge Road, 2W - Forest Lodge near Majella Rd.,

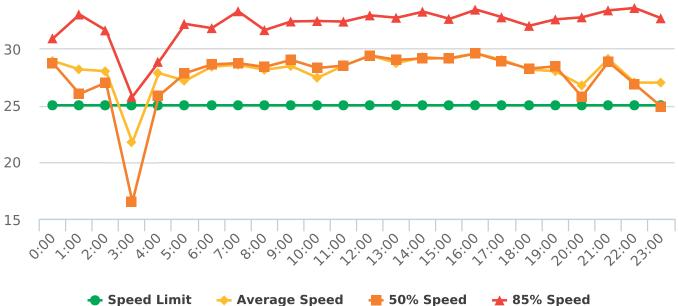
### **Overall Summary**

Total Days of Data: 7 Speed Limit: 25 Average Speed: 28.01 50th Percentile Speed: 27.56 85th Percentile Speed: 32.11 Pace Speed Range: 24-34

Minimum Speed: 5 Maximum Speed: 57

Display Status: Speed Display Average Volume per Day: 2129.0





# **Extended Speed Summary Report**



Generated by Nijesh Sthapit from Pebble Beach Community Services on Apr 19, 2019 at 9:19:35 AM

Time of Day: 0:00 to 23:59 Dates: 3/4/2019 to 3/10/2019 Site: Forest Lodge Road, 2W - Forest Lodge near Majella Rd.,

### **Overall Summary**

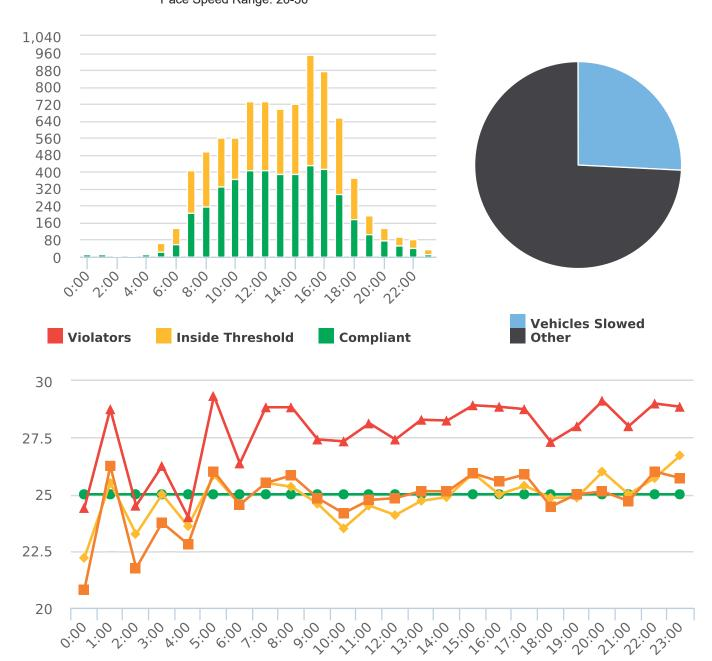
Total Days of Data: 7 Speed Limit: 25 Average Speed: 24.85 50th Percentile Speed: 24.77 85th Percentile Speed: 27.7 Pace Speed Range: 20-30

Speed Limit

Minimum Speed: 5 Maximum Speed: 45

Display Status: Speed Display Average Volume per Day: 1224.3

Total Volume: 8570



→ Average Speed

**—** 50% Speed

**★** 85% Speed

# **Extended Speed Summary Report**



Generated by Nijesh Sthapit from Pebble Beach Community Services on Apr 19, 2019 at 8:37:58 AM

Time of Day: 0:00 to 23:59 Dates: 1/28/2019 to 2/3/2019 Site: Ortega Road, 3N - Ortega Rd.

near Rancho, NB

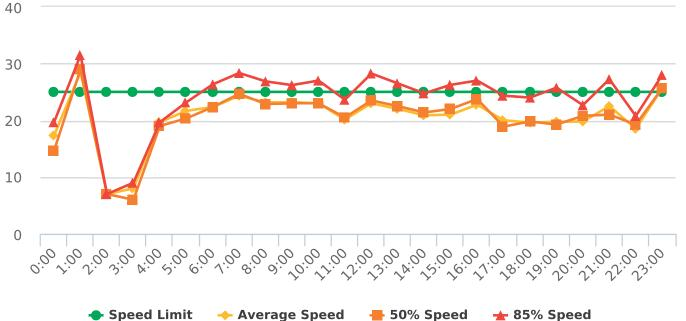
### **Overall Summary**

Total Days of Data: 7 Speed Limit: 25 Average Speed: 20.57 50th Percentile Speed: 20.42 85th Percentile Speed: 23.91 Pace Speed Range: 17-27

Minimum Speed: 5 Maximum Speed: 39

Display Status: Speed Display Average Volume per Day: 218.4





# **Extended Speed Summary Report**



Generated by Nijesh Sthapit from Pebble Beach Community Services on Apr 19, 2019 at 9:22:25 AM

Time of Day: 0:00 to 23:59 Dates: 3/11/2019 to 3/16/2019 Site: Ortega Road, 3N - Ortega Rd.

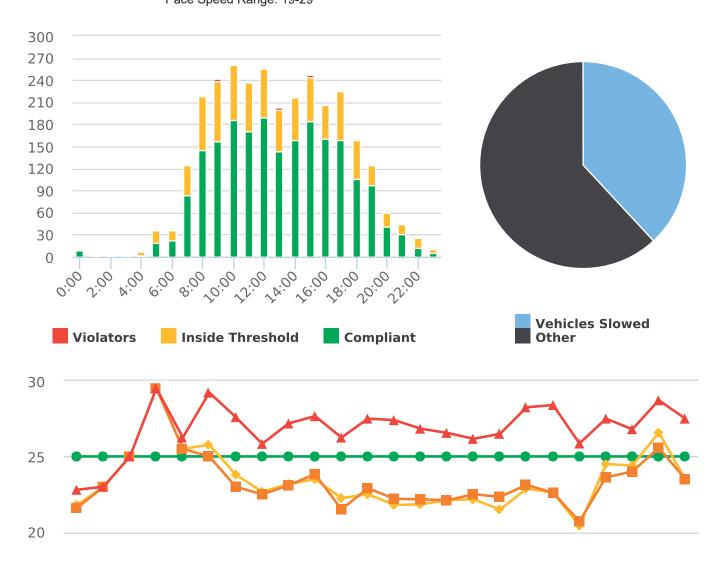
near Rancho, NB

### **Overall Summary**

Total Days of Data: 6 Speed Limit: 25 Average Speed: 23.45 50th Percentile Speed: 23.37 85th Percentile Speed: 26.85 Pace Speed Range: 19-29

Minimum Speed: 5 Maximum Speed: 36

Display Status: Speed Display Average Volume per Day: 494.0





#### ALL TRAFFIC SOLUTIONS

### **Extended Speed Summary Report**



Generated by Nijesh Sthapit from Pebble Beach Community Services on Apr 19, 2019 at 8:40:22 AM

Time of Day: 0:00 to 23:59 Dates: 2/4/2019 to 2/10/2019 Site: Ortega Road, 3S - Ortega Rd.

near Rancho, SB

### **Overall Summary**

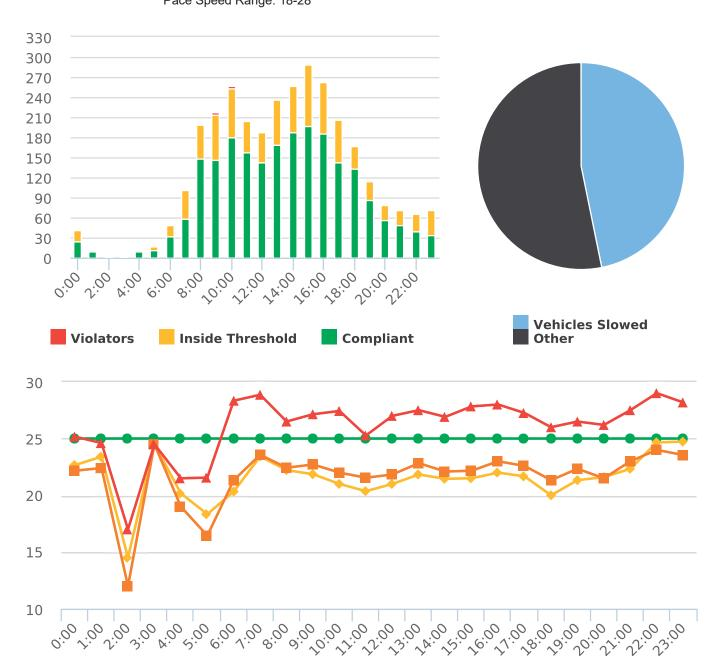
Total Days of Data: 7 Speed Limit: 25 Average Speed: 21.54 50th Percentile Speed: 21.68 85th Percentile Speed: 26.07 Pace Speed Range: 18-28

Speed Limit

Minimum Speed: 5 Maximum Speed: 41

Display Status: Speed Display Average Volume per Day: 447.1

Total Volume: 3130



→ Average Speed

**50%** Speed

**★** 85% Speed

### **Extended Speed Summary Report**



Generated by Nijesh Sthapit from Pebble Beach Community Services on Apr 19, 2019 at 9:20:3 AM

Time of Day: 0:00 to 23:59 Dates: 3/4/2019 to 3/10/2019

Site: Ortega Road, 3S - Ortega Rd.

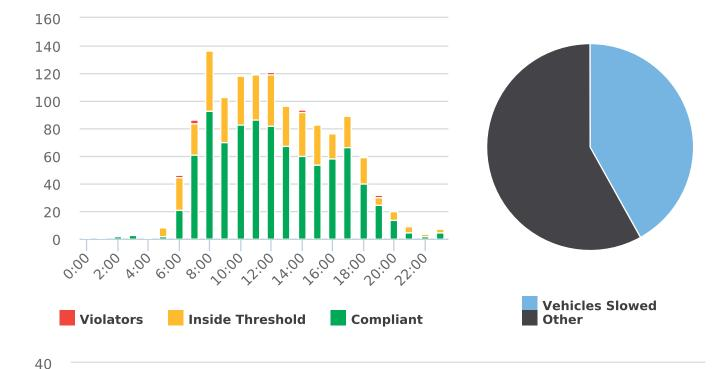
near Rancho, SB

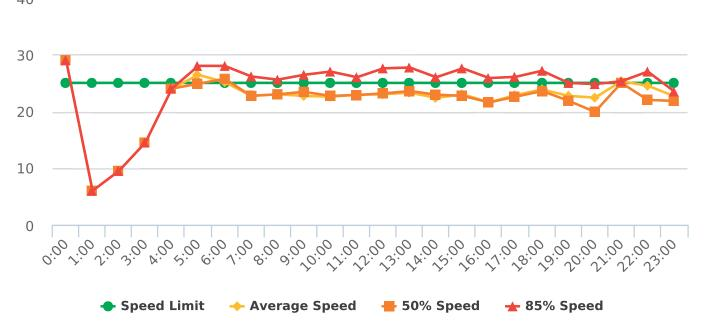
### **Overall Summary**

Total Days of Data: 7 Speed Limit: 25 Average Speed: 21.92 50th Percentile Speed: 21.62 85th Percentile Speed: 24.32 Pace Speed Range: 19-29

Minimum Speed: 5 Maximum Speed: 38

Display Status: Speed Display Average Volume per Day: 188.9





### **Extended Speed Summary Report**



Generated by Nijesh Sthapit from Pebble Beach Community Services on Apr 19, 2019 at 9:24:25 AM

Time of Day: 0:00 to 23:59 Dates: 3/18/2019 to 3/24/2019 Site: Ortega Road, 3S - Ortega Rd.

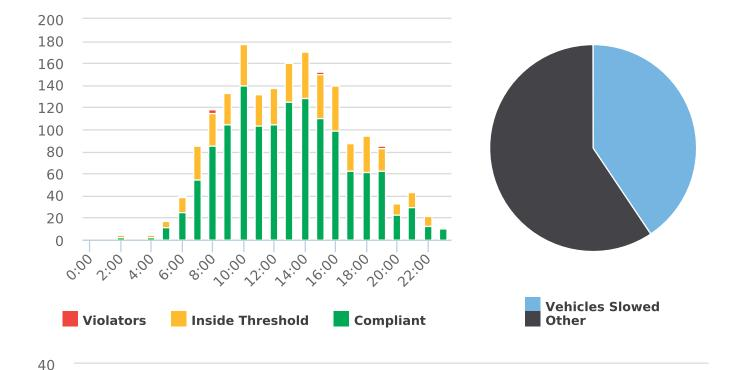
near Rancho, SB

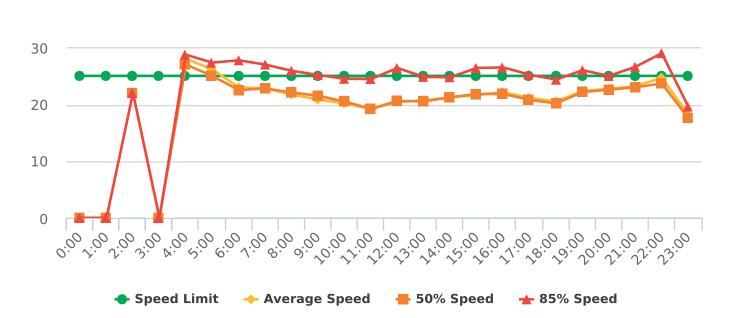
### **Overall Summary**

Total Days of Data: 7 Speed Limit: 25 Average Speed: 22.03 50th Percentile Speed: 21.83 85th Percentile Speed: 25.6 Pace Speed Range: 18-28

Minimum Speed: 5
Maximum Speed: 45

Display Status: Speed Display Average Volume per Day: 264.3





### **Extended Speed Summary Report**



Generated by Nijesh Sthapit from Pebble Beach Community Services on Apr 19, 2019 at 8:38:32 AM

Time of Day: 0:00 to 23:59 Dates: 1/28/2019 to 2/3/2019 Site: Sloat Road, 4N - Sloat Rd. near Wrangler's intersection, NB

### **Overall Summary**

Total Days of Data: 7 Speed Limit: 25 Average Speed: 26.27 50th Percentile Speed: 25.95 85th Percentile Speed: 30.97 Pace Speed Range: 22-32

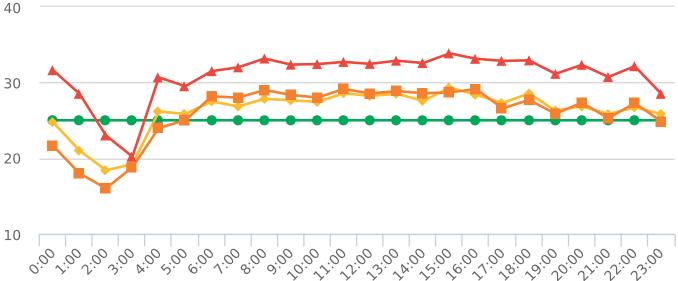
Speed Limit

Minimum Speed: 5 Maximum Speed: 48

Display Status: Speed Display Average Volume per Day: 1809.1

Total Volume: 12664





**—** 50% Speed

**★** 85% Speed

→ Average Speed

#### ALL TRAFFIC SOLUTIONS

### **Extended Speed Summary Report**



Generated by Nijesh Sthapit from Pebble Beach Community Services on Apr 19, 2019 at 9:22:44 AM

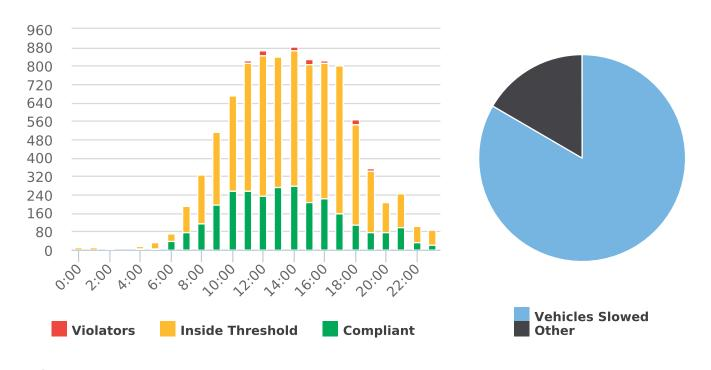
Time of Day: 0:00 to 23:59 Dates: 3/11/2019 to 3/17/2019 Site: Sloat Road, 4N - Sloat Rd. near Wrangler's intersection , NB

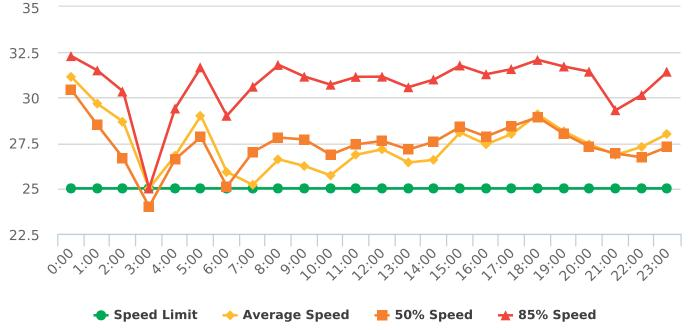
### **Overall Summary**

Total Days of Data: 7 Speed Limit: 25 Average Speed: 27.38 50th Percentile Speed: 27.42 85th Percentile Speed: 30.75 Pace Speed Range: 23-33

Minimum Speed: 5
Maximum Speed: 44

Display Status: Speed Display Average Volume per Day: 1333.6





# **Extended Speed Summary Report**



Generated by Nijesh Sthapit from Pebble Beach Community Services on Apr 19, 2019 at 8:40:47 AM

Time of Day: 0:00 to 23:59 Dates: 2/4/2019 to 2/10/2019 Site: Sloat Road, 4S - Sloat Rd. near Wranglers Intersection, SB

# **Overall Summary**

Total Days of Data: 7 Speed Limit: 25 Average Speed: 25.75 50th Percentile Speed: 26.39 85th Percentile Speed: 30.53 Pace Speed Range: 22-32

Minimum Speed: 5
Maximum Speed: 50

Display Status: Speed Display Average Volume per Day: 2456.7





### **Extended Speed Summary Report**



Generated by Nijesh Sthapit from Pebble Beach Community Services on Apr 19, 2019 at 9:24:45 AM

Time of Day: 0:00 to 23:59 Dates: 3/18/2019 to 3/21/2019 Site: Sloat Road, 4S - Sloat Rd. near Wranglers Intersection, SB

### **Overall Summary**

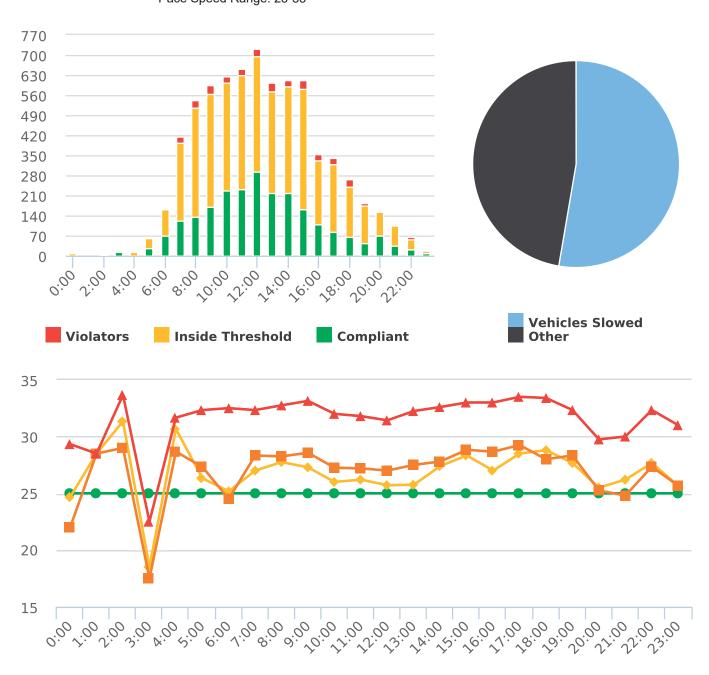
Total Days of Data: 4 Speed Limit: 25 Average Speed: 26.82 50th Percentile Speed: 26.9 85th Percentile Speed: 31.55 Pace Speed Range: 23-33

Speed Limit

Minimum Speed: 5
Maximum Speed: 51

Display Status: Speed Display Average Volume per Day: 1788.3

Total Volume: 7153



→ Average Speed

**—** 50% Speed

**★** 85% Speed

#### ALL TRAFFIC SOLUTIONS

### **Extended Speed Summary Report**



Generated by Nijesh Sthapit from Pebble Beach Community Services on Apr 19, 2019 at 8:42:7 AM

Time of Day: 0:00 to 23:59 Dates: 2/11/2019 to 2/17/2019 Site: Bird Rock Road, 5N - Bird Rock near Colton Rd. across

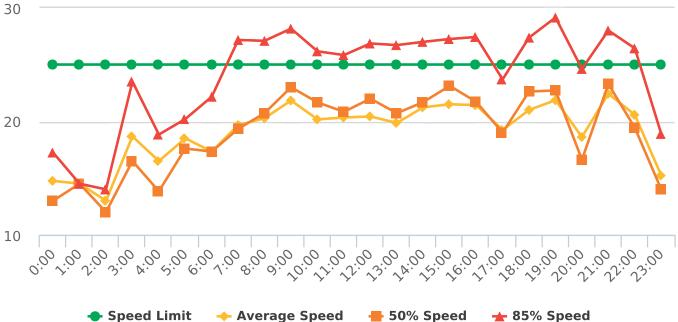
# **Overall Summary**

Total Days of Data: 7 Speed Limit: 25 Average Speed: 19.12 50th Percentile Speed: 19.05 85th Percentile Speed: 24.09 Pace Speed Range: 16-26

Minimum Speed: 5 Maximum Speed: 45

Display Status: Speed Display Average Volume per Day: 834.3





# **Extended Speed Summary Report**



Generated by Nijesh Sthapit from Pebble Beach Community Services on Apr 19, 2019 at 9:26:6 AM

Time of Day: 0:00 to 23:59 Dates: 3/25/2019 to 3/30/2019

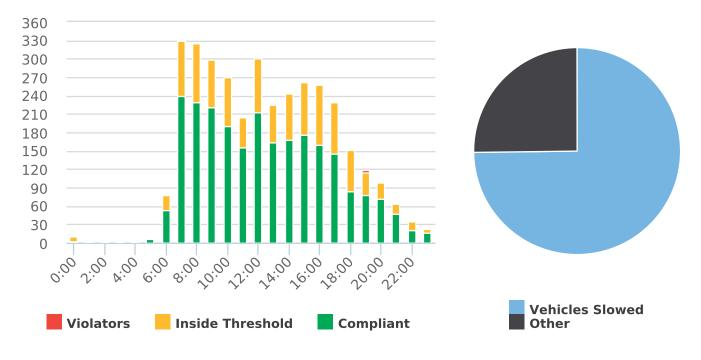
Site: Bird Rock Road, 5N - Bird Rock near Colton Rd. across

# **Overall Summary**

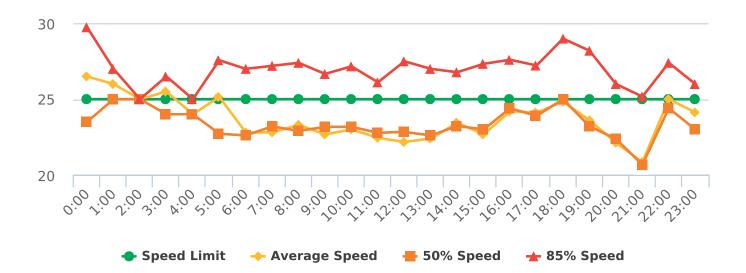
Total Days of Data: 6 Speed Limit: 25 Average Speed: 23.69 50th Percentile Speed: 23.36 85th Percentile Speed: 26.98 Pace Speed Range: 19-29

Minimum Speed: 5 Maximum Speed: 42 Display Status: Speed Display Average Volume per Day: 591.8

Total Volume: 3551



35



### **Extended Speed Summary Report**



Generated by Nijesh Sthapit from Pebble Beach Community Services on Apr 19, 2019 at 8:25:22 AM

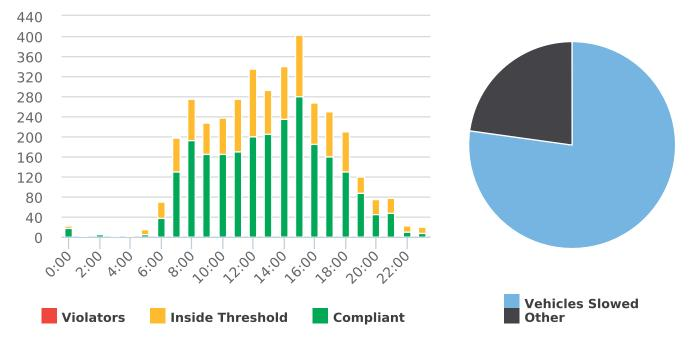
Time of Day: 0:00 to 23:59 Dates: 1/7/2019 to 1/13/2019 Site: Bird Rock Road, 5S - Bird Rock near Colton Rd. across

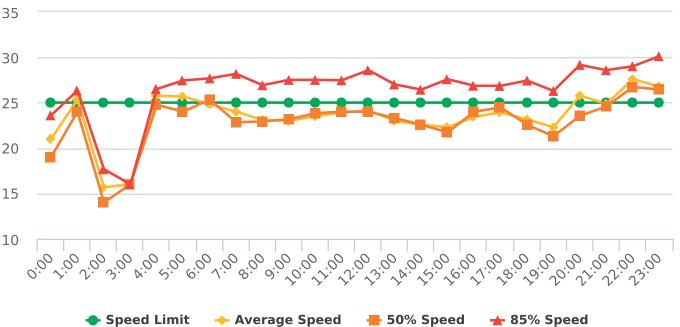
### **Overall Summary**

Total Days of Data: 7 Speed Limit: 25 Average Speed: 23.4

50th Percentile Speed: 22.87 85th Percentile Speed: 26.52 Pace Speed Range: 19-29 Minimum Speed: 5 Maximum Speed: 50

Display Status: Speed Display Average Volume per Day: 536.7





#### **Extended Speed Summary Report**



Generated by Nijesh Sthapit from Pebble Beach Community Services on Apr 19, 2019 at 8:44:24 AM

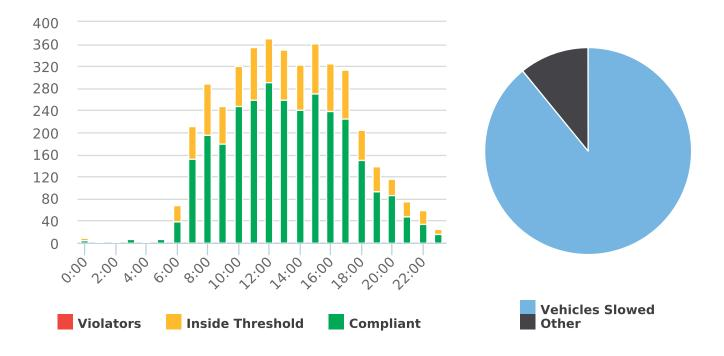
Time of Day: 0:00 to 23:59 Dates: 2/19/2019 to 2/24/2019 Site: Bird Rock Road, 5S - Bird Rock near Colton Rd. across

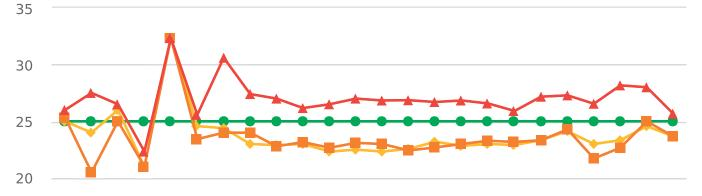
### **Overall Summary**

Total Days of Data: 6 Speed Limit: 25 Average Speed: 23.75 50th Percentile Speed: 23.57 85th Percentile Speed: 26.98 Pace Speed Range: 19-29

Minimum Speed: 5
Maximum Speed: 42
Display Status: Speed

Display Status: Speed Display Average Volume per Day: 698.7







# **Extended Speed Summary Report**



Generated by Nijesh Sthapit from Pebble Beach Community Services on Apr 19, 2019 at 8:27:43 AM

Time of Day: 0:00 to 23:59 Dates: 1/7/2019 to 1/13/2019 Site: Sloat Road, 6E - Sloat Rd. at Mestress Intersection , EB

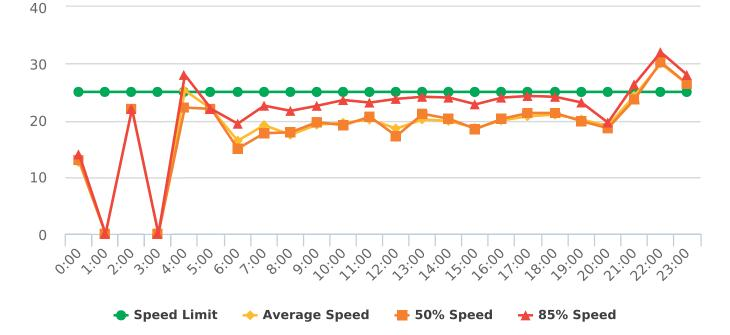
### **Overall Summary**

Total Days of Data: 7 Speed Limit: 25 Average Speed: 20.57 50th Percentile Speed: 20.36 85th Percentile Speed: 23.42 Pace Speed Range: 16-26

Minimum Speed: 5 Maximum Speed: 44 Display Status: Speed Display

Average Volume per Day: 216.1





#### **Extended Speed Summary Report**



Generated by Nijesh Sthapit from Pebble Beach Community Services on Apr 19, 2019 at 8:42:47 AM

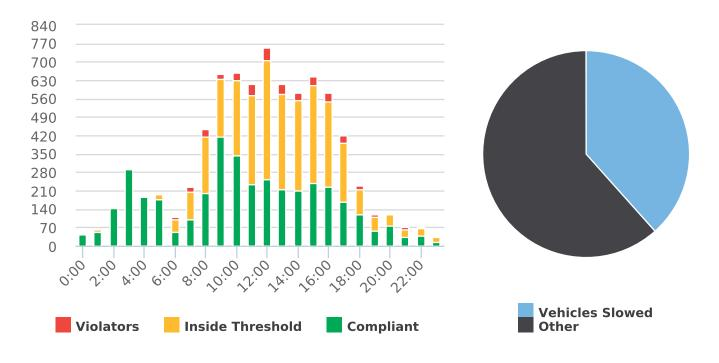
Time of Day: 0:00 to 23:59 Dates: 2/11/2019 to 2/17/2019 Site: Sloat Road, 6W- Sloat Rd. at Mestress Intersection, WB

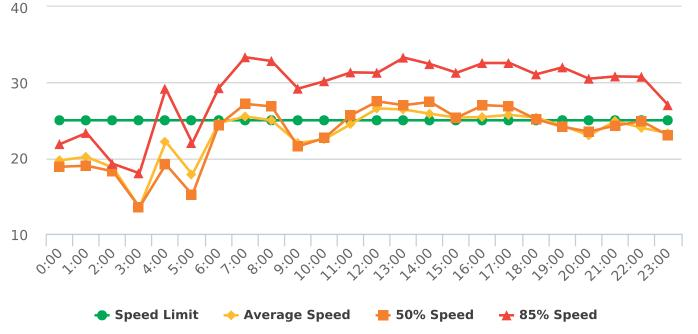
### **Overall Summary**

Total Days of Data: 7 Speed Limit: 25 Average Speed: 23.19 50th Percentile Speed: 23.26 85th Percentile Speed: 28.97 Pace Speed Range: 20-30

Minimum Speed: 5 Maximum Speed: 49

Display Status: Speed Display Average Volume per Day: 1129.7





### **Extended Speed Summary Report**



Generated by Nijesh Sthapit from Pebble Beach Community Services on Apr 19, 2019 at 9:27:48 AM

Time of Day: 0:00 to 23:59 Dates: 3/25/2019 to 3/31/2019 Site: Sloat Road, 6W- Sloat Rd. at Mestress Intersection, WB

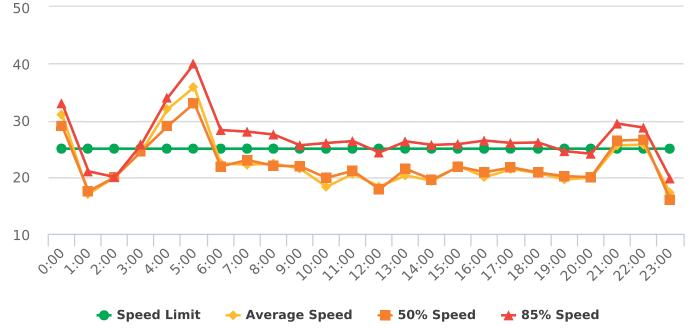
# **Overall Summary**

Total Days of Data: 7 Speed Limit: 25 Average Speed: 22.4

50th Percentile Speed: 22.33 85th Percentile Speed: 26.78 Pace Speed Range: 18-28 Minimum Speed: 5 Maximum Speed: 72

Display Status: Speed Display Average Volume per Day: 440.4





# **Extended Speed Summary Report**



Generated by Nijesh Sthapit from Pebble Beach Community Services on Apr 19, 2019 at 9:28:13 AM

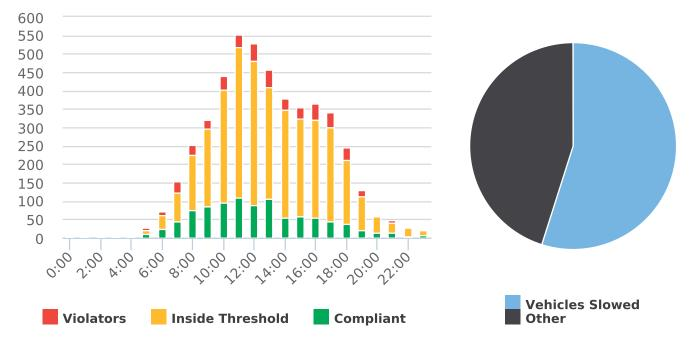
Time of Day: 0:00 to 23:59 Dates: 3/25/2019 to 3/31/2019 Site: Lopez Road, 7N - Lopez Rd. near Congress Rd., NB

### **Overall Summary**

Total Days of Data: 7 Speed Limit: 25 Average Speed: 29.53 50th Percentile Speed: 29.52 85th Percentile Speed: 33.59 Pace Speed Range: 25-35

Minimum Speed: 5 Maximum Speed: 48 Display Status: Speed Display

Average Volume per Day: 685.4





### **Extended Speed Summary Report**



Generated by Nijesh Sthapit from Pebble Beach Community Services on Apr 19, 2019 at 8:28:7 AM

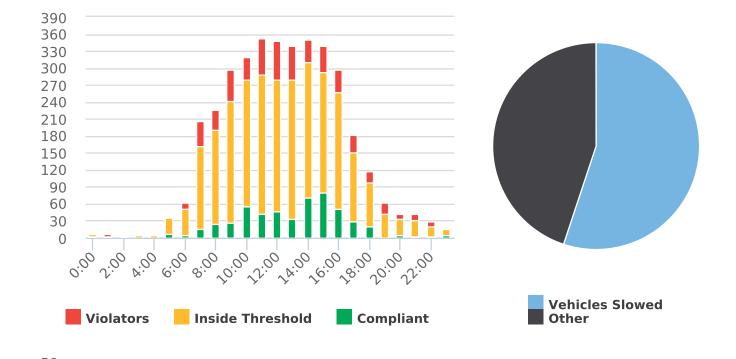
Time of Day: 0:00 to 23:59 Dates: 1/7/2019 to 1/13/2019 Site: Lopez Road, 7S - Lopez Rd. near Congress Rd., SB

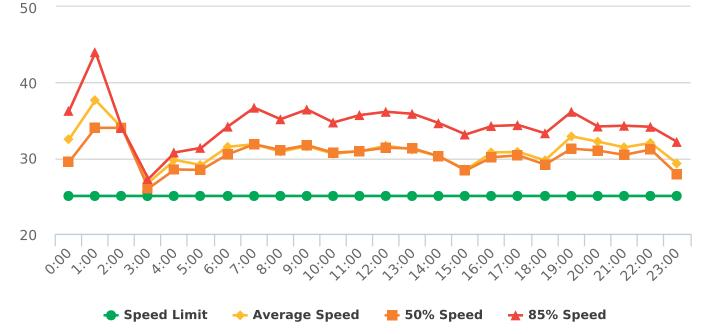
### **Overall Summary**

Total Days of Data: 7 Speed Limit: 25 Average Speed: 31.15 50th Percentile Speed: 30.41 85th Percentile Speed: 34.54 Pace Speed Range: 26-36

Minimum Speed: 5 Maximum Speed: 51

Display Status: Speed Display Average Volume per Day: 526.9





# **Extended Speed Summary Report**



Generated by Nijesh Sthapit from Pebble Beach Community Services on Apr 19, 2019 at 8:45:23 AM

Time of Day: 0:00 to 23:59 Dates: 2/19/2019 to 2/24/2019 Site: Lopez Road, 7S - Lopez Rd. near Congress Rd., SB

### **Overall Summary**

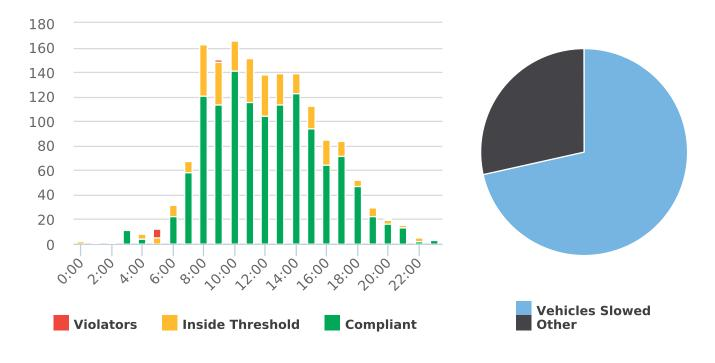
Total Days of Data: 6 Speed Limit: 25 Average Speed: 21.49 50th Percentile Speed: 20.72 85th Percentile Speed: 25.24 Pace Speed Range: 17-27

Maximum Speed: 52 Display Status: Speed Display

Average Volume per Day: 265.0

Total Volume: 1590

Minimum Speed: 5





#### **Extended Speed Summary Report**



Generated by Nijesh Sthapit from Pebble Beach Community Services on Apr 19, 2019 at 8:33:9 AM

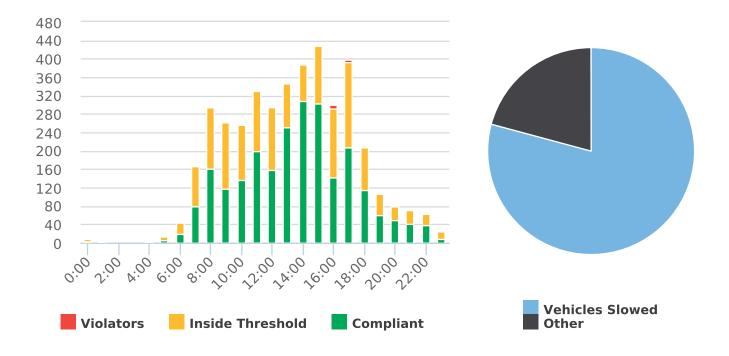
Time of Day: 0:00 to 23:59 Dates: 1/14/2019 to 1/20/2019 Site: Forest Lake Road, 8N - Forest Lake near Bristol Curve,

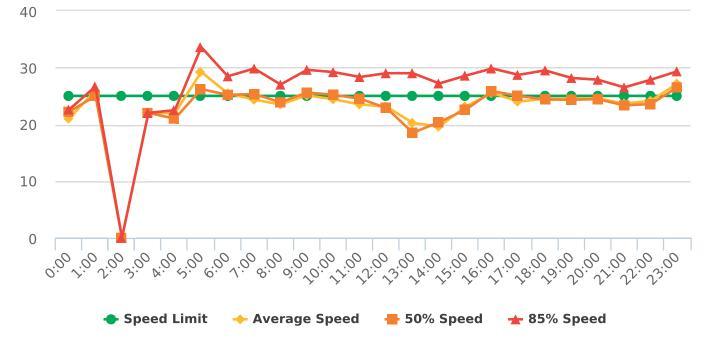
### **Overall Summary**

Total Days of Data: 7 Speed Limit: 25 Average Speed: 23.94 50th Percentile Speed: 23.82 85th Percentile Speed: 27.88 Pace Speed Range: 20-30

Minimum Speed: 5
Maximum Speed: 41

Display Status: Speed Display Average Volume per Day: 587.0





### **Extended Speed Summary Report**



Generated by Nijesh Sthapit from Pebble Beach Community Services on Apr 19, 2019 at 8:43:58 AM

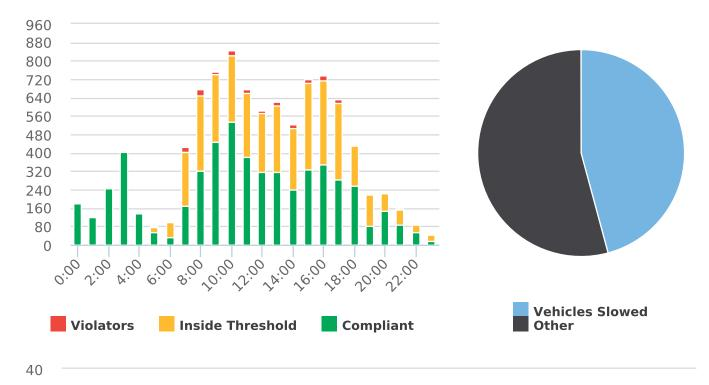
Time of Day: 0:00 to 23:59 Dates: 2/11/2019 to 2/17/2019 Site: Forest Lake Road, 8N - Forest Lake near Bristol Curve,

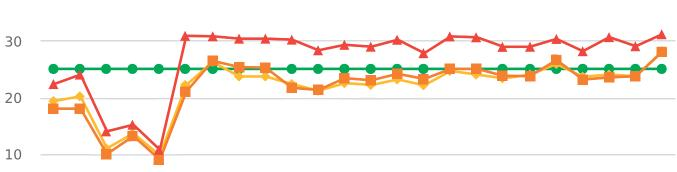
### **Overall Summary**

Total Days of Data: 7 Speed Limit: 25 Average Speed: 21.85 50th Percentile Speed: 21.89 85th Percentile Speed: 27.14 Pace Speed Range: 19-29

Minimum Speed: 5 Maximum Speed: 47

Display Status: Speed Display Average Volume per Day: 1379.7







### **Extended Speed Summary Report**



Generated by Nijesh Sthapit from Pebble Beach Community Services on Apr 19, 2019 at 9:28:40 AM

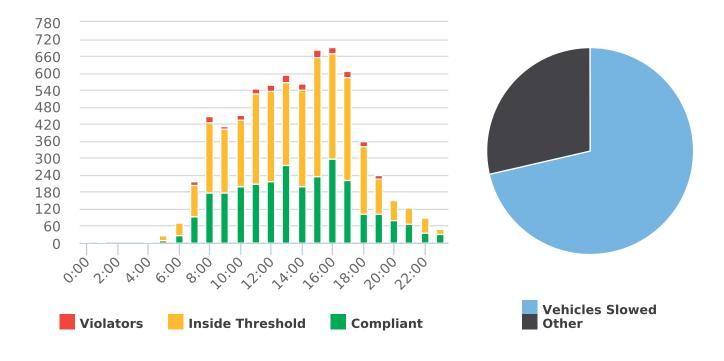
Time of Day: 0:00 to 23:59 Dates: 3/25/2019 to 3/31/2019 Site: Forest Lake Road, 8N - Forest Lake near Bristol Curve,

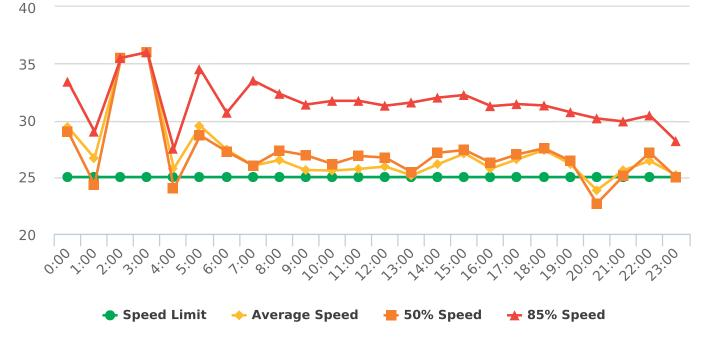
### **Overall Summary**

Total Days of Data: 7 Speed Limit: 25 Average Speed: 27.12 50th Percentile Speed: 27.16 85th Percentile Speed: 31.57 Pace Speed Range: 23-33

Minimum Speed: 5 Maximum Speed: 48

Display Status: Speed Display Average Volume per Day: 990.7





#### **Extended Speed Summary Report**



Generated by Nijesh Sthapit from Pebble Beach Community Services on Apr 19, 2019 at 8:28:34 AM

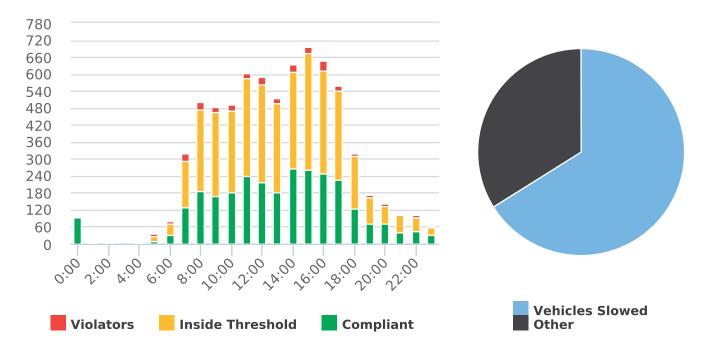
Time of Day: 0:00 to 23:59 Dates: 1/7/2019 to 1/13/2019 Site: Forest Lake Road, 8S -Forest Lake near Bristol Curve,

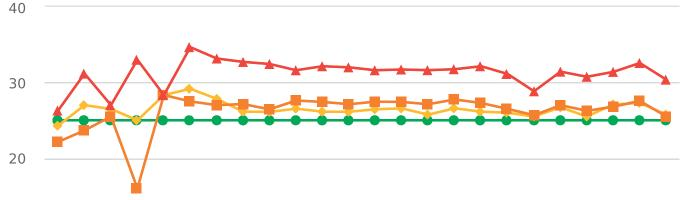
### **Overall Summary**


Total Days of Data: 7 Speed Limit: 25 Average Speed: 26.44 50th Percentile Speed: 26.18 85th Percentile Speed: 31.24 Pace Speed Range: 23-33

Minimum Speed: 5 Maximum Speed: 53

Display Status: Speed Display Average Volume per Day: 1024.6







#### ALL TRAFFIC SOLUTIONS

# **Extended Speed Summary Report**



Generated by Nijesh Sthapit from Pebble Beach Community Services on Apr 19, 2019 at 8:45:43 AM

Time of Day: 0:00 to 23:59 Dates: 2/19/2019 to 2/24/2019 Site: Forest Lake Road, 8S -Forest Lake near Bristol Curve,

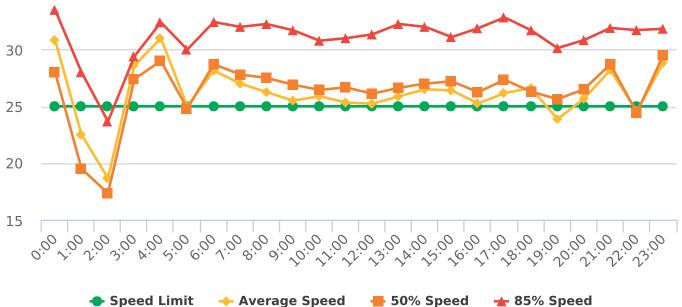
### **Overall Summary**

Total Days of Data: 6 Speed Limit: 25 Average Speed: 26.16 50th Percentile Speed: 26.32 85th Percentile Speed: 31.11 Pace Speed Range: 23-33

Minimum Speed: 5 Maximum Speed: 51

Display Status: Speed Display Average Volume per Day: 1153.8





# **Extended Speed Summary Report**



Generated by Nijesh Sthapit from Pebble Beach Community Services on Apr 19, 2019 at 8:29:16 AM

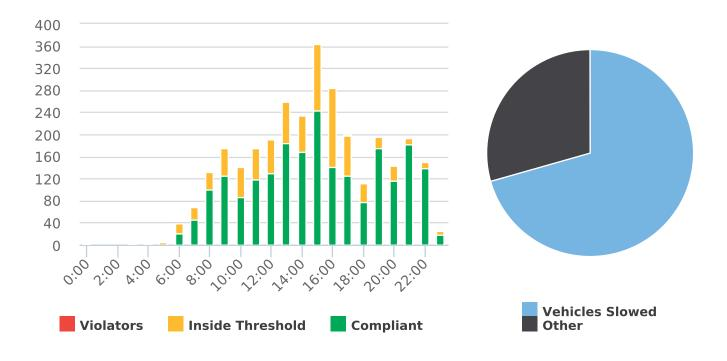
Time of Day: 0:00 to 23:59 Dates: 1/14/2019 to 1/20/2019 Site: Ronda Road, 9E - Ronda Rd. at Spruance Intersection, EB

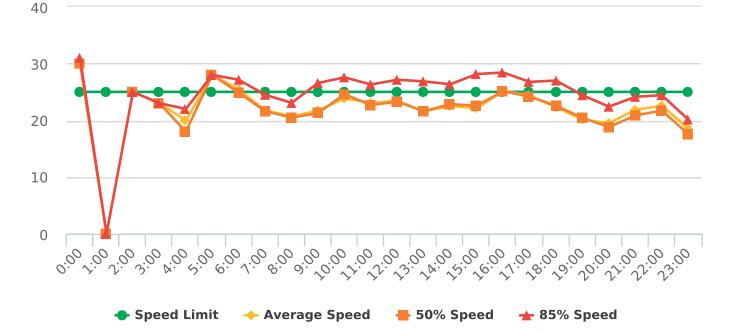
### **Overall Summary**

Total Days of Data: 7 Speed Limit: 25 Average Speed: 22.92 50th Percentile Speed: 22.65 85th Percentile Speed: 25.67 Pace Speed Range: 18-28

Minimum Speed: 5
Maximum Speed: 45
Display Status: Speed

Display Status: Speed Display Average Volume per Day: 441.7





# **Extended Speed Summary Report**



Generated by Nijesh Sthapit from Pebble Beach Community Services on Apr 19, 2019 at 8:46:54 AM

Time of Day: 0:00 to 23:59 Dates: 2/25/2019 to 3/3/2019 Site: Ronda Road, 9E - Ronda Rd. at Spruance Intersection, EB

### **Overall Summary**

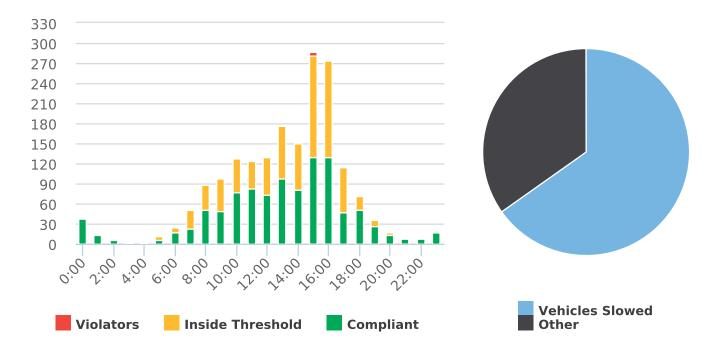
Total Days of Data: 7 Speed Limit: 25 Average Speed: 22.11 50th Percentile Speed: 21.55 85th Percentile Speed: 24.5 Pace Speed Range: 19-29

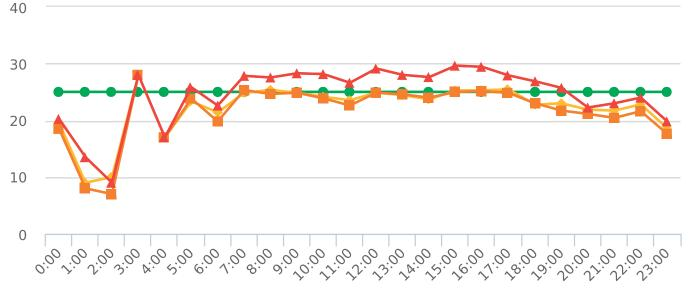
Speed Limit

Minimum Speed: 5 Maximum Speed: 40

Display Status: Speed Display Average Volume per Day: 268.9

Total Volume: 1882





**50%** Speed

**★** 85% Speed

→ Average Speed

# **Extended Speed Summary Report**



Generated by Nijesh Sthapit from Pebble Beach Community Services on Apr 19, 2019 at 8:33:42 AM

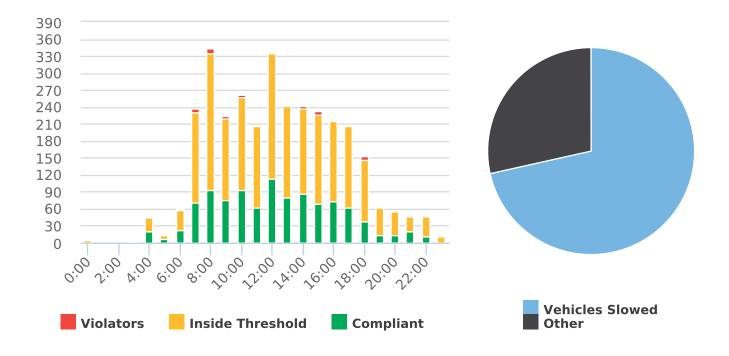
Time of Day: 0:00 to 23:59 Dates: 1/22/2019 to 1/27/2019 Site: Ronda Road, 9W - Ronda Rd. at Spruance Intersection, WB

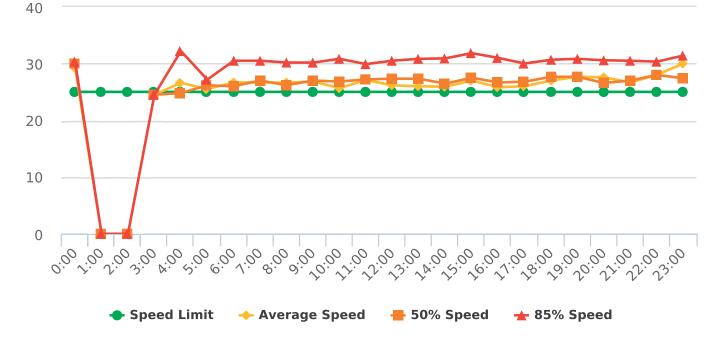
### **Overall Summary**

Total Days of Data: 6 Speed Limit: 25 Average Speed: 26.79 50th Percentile Speed: 26.91 85th Percentile Speed: 30.26 Pace Speed Range: 23-33

Minimum Speed: 5
Maximum Speed: 44
Display Status Speed: 44

Display Status: Speed Display Average Volume per Day: 544.0





# **Extended Speed Summary Report**



Generated by Nijesh Sthapit from Pebble Beach Community Services on Apr 19, 2019 at 8:47:29 AM

Time of Day: 0:00 to 23:59 Dates: 2/25/2019 to 3/3/2019 Site: Sunridge Road, 10N - Sunridge

Rd., NB

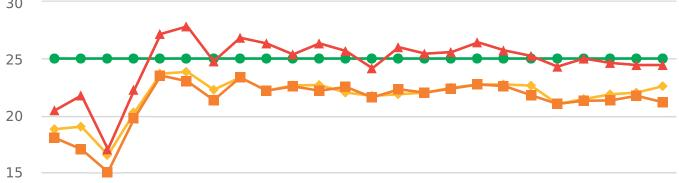
# **Overall Summary**

Total Days of Data: 7 Speed Limit: 25 Average Speed: 21.75 50th Percentile Speed: 21.33 85th Percentile Speed: 24.71 Pace Speed Range: 17-27

Minimum Speed: 5 Maximum Speed: 38

Display Status: Speed Display Average Volume per Day: 875.6







# **Extended Speed Summary Report**



Generated by Nijesh Sthapit from Pebble Beach Community Services on Apr 19, 2019 at 8:35:8 AM

Time of Day: 0:00 to 23:59 Dates: 1/22/2019 to 1/27/2019 Site: Sunridge Road, 10S - Sunridge

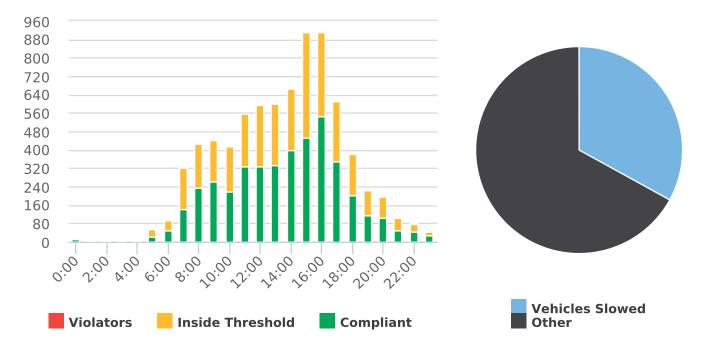
Rd., SB

### **Overall Summary**

Total Days of Data: 6 Speed Limit: 25 Average Speed: 25.41 50th Percentile Speed: 25.34 85th Percentile Speed: 28.01 Pace Speed Range: 21-31

Minimum Speed: 5 Maximum Speed: 43

Display Status: Speed Display Average Volume per Day: 1281.2





# **Extended Speed Summary Report**



60

Generated by Nijesh Sthapit from Pebble Beach Community Services on Apr 19, 2019 at 8:30:33 AM

Time of Day: 0:00 to 23:59 Dates: 1/14/2019 to 1/20/2019 Site: El Bosque Dr., 11N - El Bosque

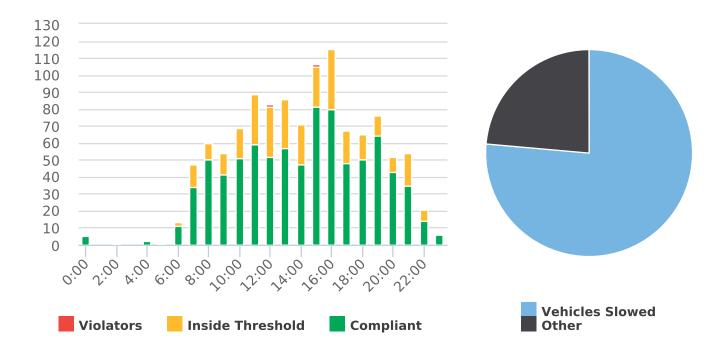
Dr., NB

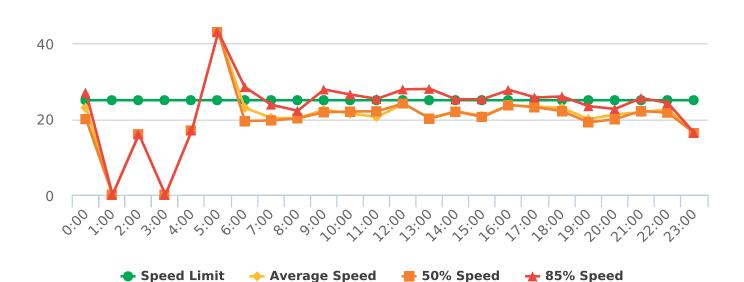
# **Overall Summary**

Total Days of Data: 7 Speed Limit: 25 Average Speed: 22.11 50th Percentile Speed: 21.66 85th Percentile Speed: 25.24 Pace Speed Range: 18-28

Minimum Speed: 5 Maximum Speed: 43

Display Status: Speed Display Average Volume per Day: 164.4





# **Extended Speed Summary Report**



Generated by Nijesh Sthapit from Pebble Beach Community Services on Apr 19, 2019 at 8:48:4 AM

Time of Day: 0:00 to 23:59 Dates: 2/25/2019 to 3/3/2019

Site: El Bosque Dr., 11N - El Bosque

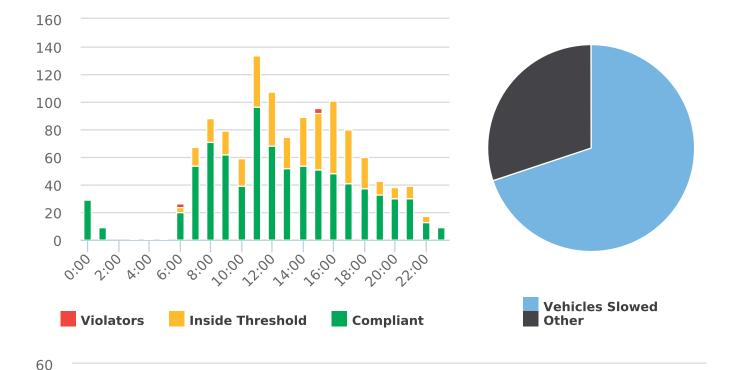
Dr., NB

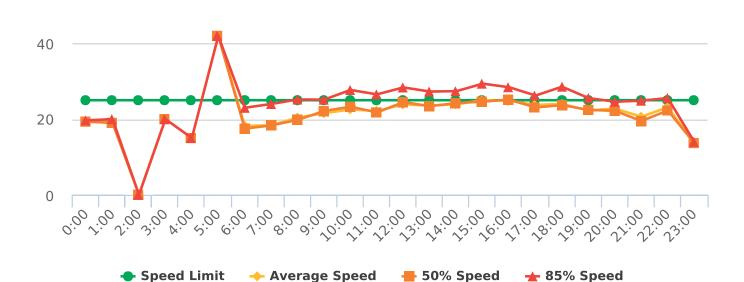
### **Overall Summary**

Total Days of Data: 7 Speed Limit: 25 Average Speed: 22.2

50th Percentile Speed: 22.04 85th Percentile Speed: 25.15 Pace Speed Range: 18-28 Minimum Speed: 5 Maximum Speed: 41

Display Status: Speed Display Average Volume per Day: 178.9





### **Extended Speed Summary Report**



Generated by Nijesh Sthapit from Pebble Beach Community Services on Apr 19, 2019 at 8:35:43 AM

Time of Day: 0:00 to 23:59 Dates: 1/22/2019 to 1/27/2019 Site: El Bosque Dr., 11S - El Bosque

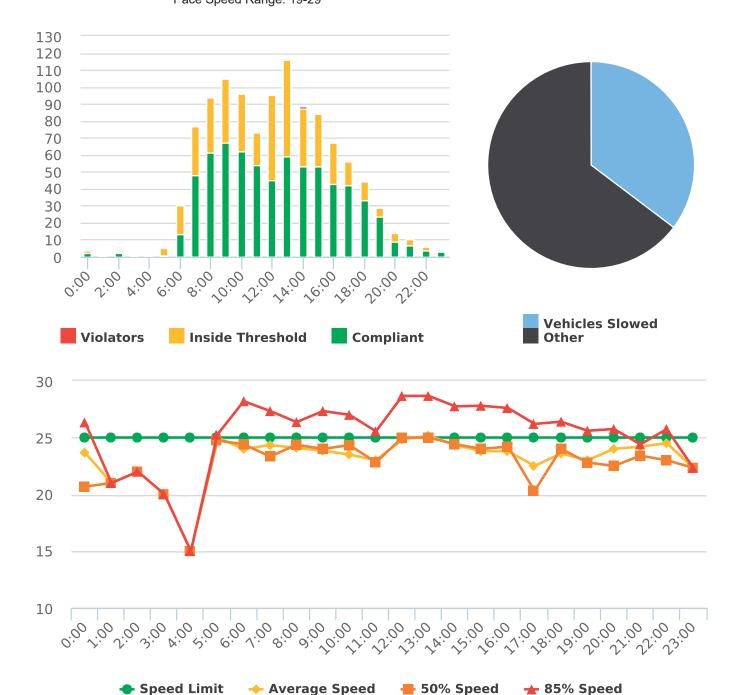
Dr., SB

### **Overall Summary**

Total Days of Data: 6 Speed Limit: 25 Average Speed: 23.15 50th Percentile Speed: 22.82 85th Percentile Speed: 25.34 Pace Speed Range: 19-29

Minimum Speed: 5 Maximum Speed: 42

Display Status: Speed Display Average Volume per Day: 184.0



# **Extended Speed Summary Report**



Generated by Nijesh Sthapit from Pebble Beach Community Services on Apr 19, 2019 at 8:48:45 AM

Time of Day: 0:00 to 23:59 Dates: 2/25/2019 to 3/3/2019 Site: Crespi Lane, 12N - Crespi Ln. near Del Ciervo , NB

### **Overall Summary**

Total Days of Data: 7 Speed Limit: 25 Average Speed: 24.35 50th Percentile Speed: 24.59 85th Percentile Speed: 28.67 Pace Speed Range: 21-31

Minimum Speed: 5 Maximum Speed: 49

Display Status: Speed Display Average Volume per Day: 729.3

