ADMINISTRATIVE COORDINATOR REPORT June 29, 2022

TO: Board of Directors

FROM: Yuriana Nuñez, Administrative Coordinator

SUBJECT: Law Enforcement Status Report for Fourth Quarter Ending

June 30, 2022

VEHICLE SPEED DATA

The four mobile speed monitor/display units were rotated among 16 locations. The measured average speeds in most residential zones were below 25mph, except for seven locations identified for high speed: Forest Lodge Road near Majella, Sloat Road near Wranglers, Forest Lake Road near Bristol Curve, Crespi Lane near Del Ciervo, 17-Mile Drive near Ocean, Sunridge Road near Chamisal, and Congress Road near Majella. The speeds at those seven locations are summarized on the attached High Speed Location Chart. Approximately one-half percent of the recorded speeds at the seven locations exceed 40 mile per hour (mph).

VEHICLE CITATION DATA

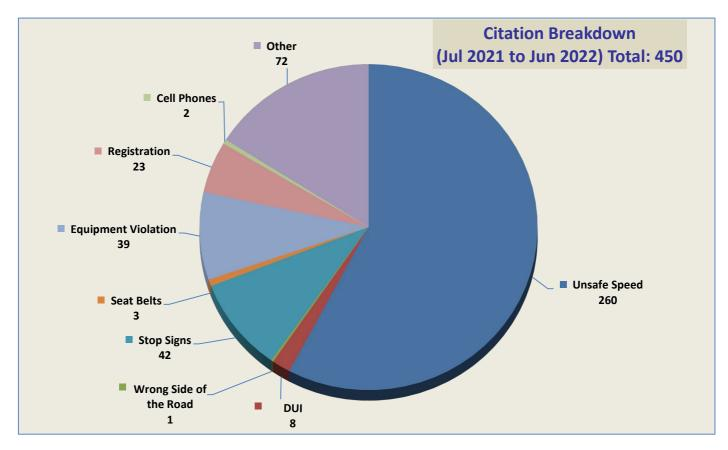
During the three-month and twelve-month periods ending June 30, 2022, California Highway Patrol issued 102 (56 for unsafe speed) and 450 (260 for unsafe speed) citations, respectively. The number of citations for the previous three-month and twelve-month periods ending March 31, 2022, were 74 (41 for unsafe speed) and 470 (274 for unsafe speed). A breakdown of the type and location of citations issued in the past quarter and fiscal year is summarized on the attached charts and maps.

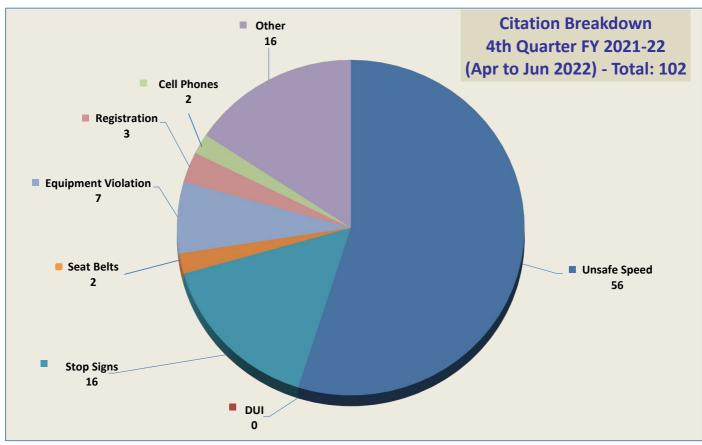
Attachments:

- 1. High Speed Location Chart
- 2. Citation Charts
- 3. Citation by Location Maps

Vehicle Traffic and Speed Statistics at Higher Speed Locations April - June 2022

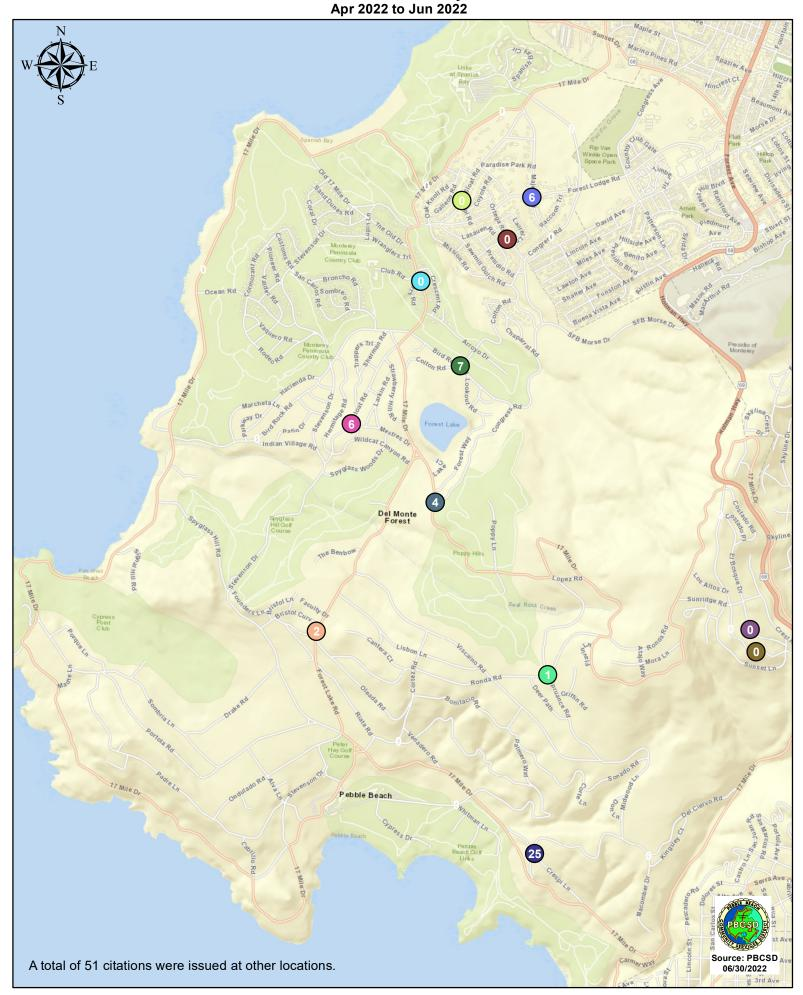
Location	Travel Direction	Period 2021	Traffic Count	41-45 mph	46-50 mph	Over 50 mph
Forest Lodge near Majella	East	04/18 - 04/25	16,654	130	19	4
Forest Lodge near Majella	West	04/25 - 05/02	13,731	56	15	5
Forest Lodge near Majella	East	06/13 - 06/20	4,500	3	3	0
Forest Lodge near Majella	West	06/20 - 06/27	5,177	1	0	0
Sloat Road Near Wranglers	North	04/18 04/25	11,069	33	4	0
Sloat Road Near Wranglers	South	04/25 - 05/02	10,065	48	5	8
Sloat Road Near Wranglers	North	06/13 - 06/20	15,397	93	12	6
Sloat Road Near Wranglers	South	06/20 - 06/27	13,111	44	9	5
Forest Lake Rd. near Bristol Curve	North	05/02 - 05/09	7,762	20	1	1
Forest Lake Rd. near Bristol Curve	South	05/09 - 05/16	15,190	15	6	5
Forest Lake Rd. near Bristol Curve	North	06/27 - 07/05	8,809	14	3	3
Crespi Lane near Del Ciervo	North	05/16 - 05/23	2,174	8	2	0
Crespi Lane near Del Ciervo	South	05/23 - 05/31	8,316	71	12	2
17-Mile Drive near Ocean	North	04/04 - 04/11	1,067	0	0	0
17-Mile Drive near Ocean	South	04/11 - 04/18	1,390	0	0	0
17-Mile Drive near Ocean	North	05/31 - 06/06	6,954	92	17	12
17-Mile Drive near Ocean	South	06/06 - 06/13	12,285	219	44	22
Sunridge Road near Chamisal	North	04/04 - 04/11	6,477	2	0	0
Sunridge Road near Chamisal	North	05/31 - 06/06	13,191	4	1	0
Sunridge Road near Chamisal	South	06/06 - 06/13	12,159	5	1	0
Congress near Majella	North	05/16 - 05/23	2,187	64	24	11
Congress near Majella	South	05/23 - 05/31	1,868	27	10	9
Total			189,533	949	188	93
Percent of Total				0.50%	0.10%	0.05%





Note: In addition to the citations above, CHP gave 117 verb al warnings and assisted 214 motorist during 4th Quarter FY 2021-22.

CHP Traffic Enforcement Program Number of Citations Issued by Locations Apr 2022 to Jun 2022



CHP Traffic Enforcement Program Number of Citations Issued by Locations Jul 2021 to Jun 2022

